

Available online at http://www.journalcra.com

International Journal of Current Research Vol. 8, Issue, 11, pp.42215-42221, November, 2016 INTERNATIONAL JOURNAL OF CURRENT RESEARCH

RESEARCH ARTICLE

AUTHENTIC-TIME METROPOLIS-SCALE TAXI RIDESHARING

*Sai Prasad, K., Ilaiah Kavati, Anil, C. H. and Sai Prasad, G.

Department of CSE, MLR Institute of Technology, Hyderabad, India

ARTICLE INFO

ABSTRACT

Article History: Received 10th August, 2016 Received in revised form 09th September, 2016 Accepted 21st October, 2016 Published online 30th November, 2016

Key words:

Taxi-ridesharing, Metropolis, Ridesharing Cloud, transportation systems. A taxi-sharing framework that acknowledges taxi travelers' continuous ride demands sent from cell phones and timetables legitimate taxis to get them by means of ridesharing, subject to time, limit, and money related limitations. The fiscal imperatives give motivating forces to both travelers and cabbies: travelers won't pay more contrasted and no ridesharing and get remunerated if their travel time is extended because of ridesharing; cab drivers will profit for all the temporary route separation because of ridesharing. A portable cloud engineering based taxi-sharing framework is developed. Taxi riders and cab drivers utilize the taxi-sharing administration gave by the framework by means of a cell phone App. The Cloud first discovers competitor taxis rapidly for a taxi ride demand utilizing a taxi looking calculation upheld by a spatiotemporal list. A booking procedure is then performed in the cloud to choose a taxi that fulfills the solicitation with least increment in travel separation. We constructed a trial stage utilizing the GPS directions created by morethan 5,000 taxis over a time of 45 days.

Copyright©2016, Ilaiah et al. This is an open access article distributed under the Creative Commons Attribution License, which permits unrestricted use, distribution, and reproduction in any medium, provided the original work is properly cited.

Citation: Dr. K. Ilaiah, Sai Prasad, K., Anil, C. H. and Sai Prasad, G. 2016. "Authentic-time metropolis-scale taxi ridesharing", *International Journal of Current Research*, 8, (11), 42215-42221.

INTRODUCTION

Taxi is a critical transportation mode amongst open and private transportations, delivering million of passengers to various areas in urban regions. Nonetheless, taxi requests are typically much higher than the quantity of taxis in crest hours of significant urban areas, bringing about that numerous individuals invest a long energy in roadsides before getting a taxi (Ma et al., 2015). Expanding the quantity of taxis appears an undeniable arrangement. In any case, it brings some negative impacts, e.g., creating extra activity out and about surface and more vitality utilization, and diminishing cabbie's salary (considering that requests of taxis would be lower than number of taxis at general hours). Ongoing taxi-sharing has not been all around investigated, however ridesharing taking into account private autos, known as carpooling or repeating ridesharing, was concentrated on for a considerable length of time to manage individuals' standard drives, e.g., from home to work (Baldacci et al., 2004; Calvo et al., 2004). As opposed to existing ridesharing, constant taxi-sharing is additionally testing in light of the fact that both ride demands and positions of taxis are very dynamic and hard to foresee. To begin with, travelers are frequently sluggish to arrange a taxi trip ahead of time, and as a rule presents a ride ask for in no time before the takeoff. Second, a taxi always goes on streets, getting and

Department of CSE, MLR Institute of Technology, Hyderabad, India.

dropping off travelers. Its destination relies on upon that of travelers, while travelers could go anyplace in a city. This approach provide details regarding a framework in light of the versatile cloud design, which empowers continuous taxipartaking in a down to earth setting. In the framework, cab drivers freely decide when to join and leave the administration utilizing an App introduced on their cell phones. Travelers submit continuous ride demands utilizing the same App (on the off chance that they will impart the ride to others). Every ride demand comprises of the beginning and destination of the outing, time windows obliging when the travelers need to be gotten and dropped off in most case, the pickup time is available. In this paper, we implemented Maet al., 2015 approach for Hyderabad city and developed the web page.

Related works

The taxi-sharing issue can be seen as a unique individual from the general class of the dial-a-ride issue (DARP). The DARP is begun from and has been considered in different transport situations, strikingly merchandise transport (Dumas *et al.*, 1991), para transit for impaired and elderly staff (Beaudry *et al.*, 2010), and so on. Existing chips away at the DARP have fundamentally centered on the static DARP, where all client ride solicitations are known in priori. Since the general DARP is NP-hard, just little cases (including just a couple of autos and many ride solicitations) can be understood ideally (regularly by depending on whole number programming methods, see (Cordeau, 2003; Hvattum *et al.*, 2007). Extensive static DARP

^{*}Corresponding author: Sai Prasad, K.

cases are typically settled by utilizing the two stage planning system (Xiang *et al.*, 2006; Cordeau and Laporte, 2007; J.-F. and L. G, 2003; Attanasio *et al.*, 2004) with heuristics. In particular, the stage I parcels ride demands into some gathering and figures an underlying timetable for conveying the riders in every gathering. In stage II, ride solicitations are swapped between various gatherings, meaning to discover new timetables enhancing a predefined target capacity. Little research has been completed on the element DARP, where solicitations are created on the fly. Past deals with the element DARP issue (Horn, 2002) keeps on adjusting the two-stage planning system. In any case, the two-stage technique is not attainable for the continuous taxi sharing

System architecture

As appeared by the red broken bolt (an), a taxi consequently reports its area to the cloud by means of the portable App when

- (i) The taxi builds up the association with the framework, or
- (ii) A rider gets on and off a taxi, or
- (iii) At a recurrence (e.g., like clockwork) while a taxi is associated with the framework.

A city is divided into disjoint cells and keep up an element spatio-fleeting list amongst taxis and cells in the indexing server (point by point in Section 4.1), delineated as

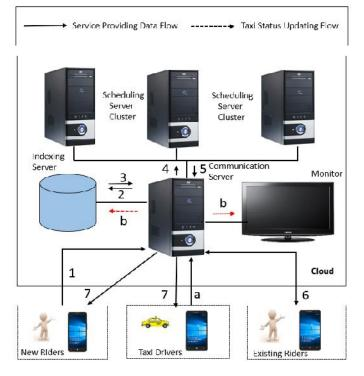


Fig. 1. System process (Source: Ma et al., 2015)

the broken bolt (b). Indicated by the strong blue arrow_1, a rider presents another ride demand Q to the Communication Server. Fig. 1 demonstrates the comparing interface on a rider's advanced mobile phone where the blue pin remains for the present area of the rider. All approaching ride solicitations of the framework are spilled into a line and after that handled by first-start things out serve standard. For every ride demand Q, the correspondence server sends it to the Indexing Server to hunt down applicant taxis SV that are prone to fulfill Q, portrayed as the blue bolt_2. Utilizing the kept up

spatiotemporal record, the indexing server returns SV to the correspondence server, indicated by the blue arrow_3.

Searching algorithms and scheduling algorithms

The taxi looking module rapidly chooses a little arrangement of hopeful taxis with the assistance of the spatio-transient file. This approach first portray the record structure and after that detail the seeking calculation.

a. Single-Side Taxi Searching

Presently we are prepared to depict the first taxi seeking calculation. For the clarity of portrayal, please consider the illustration appeared in. Assume there is an inquiry Q and the present time is t_{cur} : g7 is the framework cell in which Q:o is found. g7's transiently requested matrix cell list g7: It g is appeared on the privilege of. g7 is the primary matrix cell chose by the calculation. Some other self-assertive matrix cell gi is chosen by the seeking calculation if and just if Eq. (1) holds, where ti7 speaks to the travel time from framework cell gi to lattice cell g7.

$$t_{cur} + t_{i7} \le Q. Pw. l. \tag{1}$$

Eq. (1) shows that any taxi right now inside lattice cell gican enter g7 before the late bound of the pickup window utilizing the travel time between the two network cells (on the off chance that accept that every framework cell crumples to its stay hub) ti7 þ tcur _ Q:pw: l (1) To rapidly discover all matrix cells that hold Eq. (1), the single-side seeking calculation essentially tests all network cells in the request protected rundown g7: lt c and finds the primary framework cell gf which neglects to hold Eq. (1). At that point all taxis in lattice cells before gf in rundown g7: lt c are chosen as applicant taxis. In, lattice cell g3, g5 and g9 are chosen by the seeking calculation. At that point for each chose network cell gs, the calculation chooses taxis (in gs : lv) whose ta is no later than Q: wp: 1 _ ts7. For example, Fig. 8 demonstrates how taxis are chosen from framework cell g7 and g3. The taxi which can fulfill Q with the littlest increment in travel separation must be incorporated into one of the chose lattice cells (under the suspicion that every network cell breakdown). Lamentably, this calculation just considers taxis as of now "close to" the pickup purpose of a question (along these lines called singleside pursuit). As the quantity of chose matrix cells could be huge, this calculation may bring about numerous taxis recovered for the later planning module (consequently expanding the whole calculation cost), which is unquestionably not alluring for an unbending real time application like taxi ridesharing.

b. Dual-Side Taxi Searching

The double side seeking is a bi-directional looking procedure which chooses framework cells and taxis from the inception side and the destination side of a question at the same time. These cells are dictated by examining g7 :lt c, the transiently arrange lattice cell rundown of g7. That is, every network cell in g7 : lt c which holds Eq. (2) is a hopeful cell to be sought at the starting point side. Eq. (2) demonstrates that any taxi right now inside framework cell gi can enter g7 before the late bound of the pickup window utilizing the most recent travel time between the two network cells (expecting every matrix cell falls to its grapple hub). The red number in each such lattice cell shows its relative position in g7 :lsc, the spatially requested framework rundown of g7

$$t_{cur} + t_{i7} \le Q. \, dw. \, l. \tag{2}$$

Squares loaded with dabs demonstrate the applicant lattice cells to be gotten to by the looking calculation at Q:d side. In like manner, each such network cell gj is found by checking g2: It c to choose all matrix cells which holds Eq. (3), which demonstrates that any taxi as of now in gj can enter the g2 before the late bound of the conveyance window (expecting that every framework cell breakdown to its stay hub). In this case, g6 is the main fulfilling network cell as appeared by

$$t_{cur} + t_{j2} \le Q. \, dw. \, l. \tag{3}$$

at that point represents the looking procedure regulated. The calculation keeps up a set So and a set Sd to store the taxis chose from Q:o side and Q:d side individually. At first, both So and Sd are unfilled. The initial phase in the seeking is to include the taxis chose from taxi list g7: lv to taxi set So as portrayed in, and include the taxis chose from taxi list g2 : lv to taxi set Sd as delineated by 10b. At that point the calculation computes the convergence of So and Sd.

c. Time Window Constraints

A timetable of n focuses, there is unmistakably O n2 ð Þ approaches to embed another ride demand into the calendar. To embed Q3:o after point Q1:o ideally, the calculation needs to locate the main way (beginning from the most limited way) from Q1 : o to Q3 : o which permits the taxi to land at Q3 : o amid Q3 : pw given the booked entry time at Q1 : o. Since the most brief way is frequently not the quickest one while considering genuine street activity, it is likely that various ways should be figured before finding the principal palatable way from Q1 : o to Q3 : o: Denote by ! the travel time of the quickest way starting with one area then onto the next area, and tw represents the time spent waiting for the traveler if the taxi arrives Q3 : o in front of Q3 : pw : e. Eq. (4) gives the travel time delay, signified by td after insertingQ3 : o betweenQ1 : o and Q2 : o

$$t_d = (Q_1.o \to Q_3.o) + (Q_3.o \to Q_2.o) + t_w - (Q_1.o \to Q_2.o)$$
(4)

d. Monetary Constraints

The primary rider money related imperative says that any rider who takes part in taxi-sharing ought to pay close to what she would pay in the event that she takes a taxi independent from anyone else. The second rider financial imperative says that if a possessed taxi V is to get another rider Q, then every rider P right now sitting in V whose travel time is protracted because of the pickup of Q, ought to get an abatement in taxi passage; and the toll decline ought to be corresponding to P's increment in travel time. a taxi status V anda new ride demand Qn, under what conditions will V fulfill the above three fiscal requirements as for Qn.Denote by Q1;Qn 1 the riders required in the present timetable of V before the join of Qn. Likewise mean by di the separation amongst Qi:o and Qi:d out and about system; i ¼ 1; ...; n. Mean by fi the taxi passage of rider Qi if V grabs Qn. Indicate by F : Rb ! Rb the passage figuring function, which maps the flew out separation to the taxi admission. Function F can be characterized by some

transportation power or taxi organization. At that point the principal money related imperative can be expressed by Eq. (7)

$$f_i \le F(d_i), i = 1, \dots, n. \tag{7}$$

Denote by M the revenue of the driver if she picks up Qn and by D the travel distance of the new route after the pickup. Then the driver monetary constraint is expressed by Eq. (8)

$$M \ge F(D). \tag{8}$$

Since M $\frac{1}{4}$ Sfi, we then have Eq. (9) by bridging the two equations above

$$F(D) \le M = \sum f_i \le \sum F(d_i), i = 1, \dots, n.$$
(9)

We in this way present a parameter Qi:r for every rider Qi, which introduces Qi's adequate cash to-time rate. That is to say, Qi underpins the pickup of another rider just when the proportion of the passage decline to the travel time increment is bigger than Qi:r. The above requirement is communicated by Eq. (10). Also, an insertion fulfills the fiscal limitations just when every single current rider on the taxi bolsters the pickup choice

$$f_n = F(d_n) - f, \tag{10}$$

Evaluation

a. Data Set

i) Road networks: We perform the experiments using the real road network of Hyderabad, which contain 90,569 road nodes and 121,209 road segments.

ii) Taxi Trajectories: The taxi direction information set contains the GPS direction of more than 5000 taxis amid a time of 45 days traversing from February to March in the year of 2016. The aggregate separation of the information set is more than 300 million kilometers and the quantity of focuses achieve 620 million. After excursion division, there are in all out 15 million treks, among which 42 percent are involved outings and 48 percent are no occupied trips. We outline possessed trek to the street system of Hyderabad utilizing the guide coordinating calculation proposed.

iii) Experimental Platform: To approve this framework under viable settings, rather than producing arbitrary ride demands and beginning taxi statuses, we mine the direction information set to manufacture an exploratory stage. From the authentic direction information set, the stage learns data in regards to 1) the conveyance of the ride demands out and about system after some time of day, and 2) the versatility examples of the taxis. With this educated information, the stage then produces a practical ride demand stream (implying that the root destination combines and time windows of ride solicitations take after the scholarly appropriation) and introductory taxi statuses for our examinations.

iv)Ride request stream: The objective is to create constant ride asks for that are as reasonable as could be allowed. For this reason, we first discretize one day into little time spans, meant by fj's. Signify all street portions by ri's. We appoint all chronicled ride demands into time periods. Expect that the landings of ride solicitations on every street fragment roughly take after a Poisson conveyance amid time span fj.

$$\lambda_i^j = \frac{C_i^j}{len(f)},\tag{14}$$

b. Baseline Methods: The Non-Taxi-sharing technique (NR) disallows taxi-sharing and accept that an empty taxi moves to get the rider that it can get up at the most punctual time.

c. Taxi searching step: A taxi-sharing method is single-side if the taxi searching algorithm retrieves taxis only from the origin side of a request; otherwise, it is dual-side.

d. Taxi Scheduling step: A taxi-sharing technique is called best fit where the taxi booking process tries all hopeful taxis returned by the taxi seeking calculation. Something else, is called first-fit if the planning procedure ends once it finds a taxi that fulfills the ride request.(SB), Dual-side and First Fit Taxi-sharing (DF), Dual-side and Best-fit Taxi-sharing (DB). The passage computation capacity F ¹/₄ pD, where D is the voyage separation and p is some consistent cost for a unit voyaged separation. The cash to-time rates of ride solicitations are expected to take after an exponential appropriation with a mean quality m.

RESULTS

The below screen shots explains how a user can login.

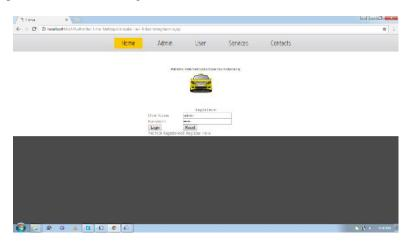


Fig. 2. Login credentials are required for valid authentication



Fig. 3. Admin can add vehicles and view routes, requests

C	 Sectore And And And And And And And And And And	Tame_Met opcilis-scale_Ta	. Johemaling/additiones.jsp				191
	Home	Add routes	Add Vehicles Process Requests	View Routes View Users	View vehicles LogOut	View Requests	
			webzame zalman atratus. And	lanta Tinu mik pela Scale Tun I	blockerer		
			Select over the our contract and		Terraria .		
			- Webse they Konis Name	(Strant)	Au		

Fig. 4. Admin can upload the location

1 Home	×						
← → C () los	calhost.8084/Authentic-T	ime_Metropolis-scale_Ta	6_Ridesharing/addvehicles.jsp				☆ 1
	Home	Add routes	Add Vehicles	View Routes	View vehicles	View Requests	
			Process Requests	View Users	LogOut		
			Welcome Administrator_Auth	ertic-Time metropolis-Scale Tau F	Ridesharing		
			Select Vehicle Type: Vehicle No:	Vehicles Details Sedan	•		
			Vehicle Owner Name: Vehicle Driver Name: Vehicle Driver Password: Vehicle Driver Phone No:				
			Vehicle Company Name: Vehicle Varlant Name:				
			Vehicle Charge Per KM: Vehicle Seating Capacity: Add Vehicle	Reset			
			And Vance	Read			
~							
🚱 🗔 😥	8 & 0	0 0 E					🔍 🕼 († 929 PM

Fig. 5. Add vehicle details

- Home	×						600	×
← → C 0 lo	calhost.8084/Authentic-Ti	ime_Metropolis-scale_Ta	xi_Ridesharing/processreq.jsp				\$	1
	Home	Add routes	Add Vehicles	View Routes	View vehicles	View Requests		
			Process Requests	View Users	LogOut			
			Welcome Administrator, J	Authentic Time metropolis-Scale Taxi R	idesharing			
				Process The Request				
			Select User Name:	firm The Request				
			From:	Ameerpet				
			To:	Mehdipatnam				
			Number of Riders:	1				
			Date:	2016-10-05				
			Time: Type Of Vehicle:	23.58				
			type of venicle.	Sedan Submit				
				Submit				
-								
(3) 🖂 🔒	9 🛓 🧕	0 0 0					🕒 🔐 🔹 9:54 P	

Fig. 6. Admin can accept the request

		Home	view	Confirmations Book		Routes	Logout	
				Authentic Timo metropole	s Scalo Taxi Ridosharing	e.		
r to Driver	T51670							
name SAI	location AMEERPET	drivername goud	vehicleno TS1670	lati 17.4374614	longi 78.4482878			
20.0	Sumeero es	Sour	121070	10.4314014	1004402010	CLICK		
SAI	MEHDIPATNAM	goud	T51670	17.3916361	78,1100618	CHOW		
						ULU		
						HENE		

Fig. 7. Vehicle and Driver details

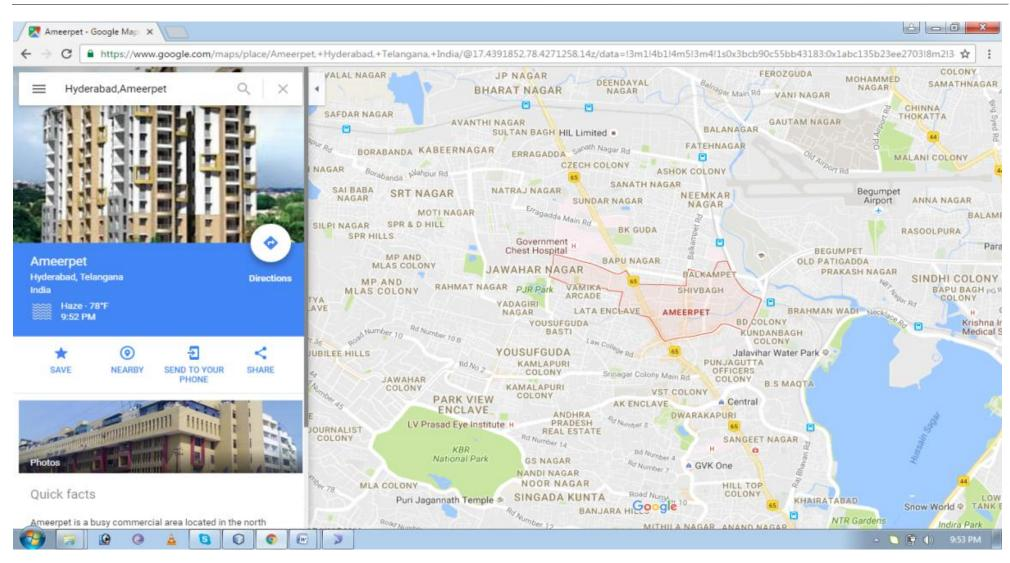


Fig. 8. Route preferred by the user

Conclusion

Firstly, this framework can improve the conveyance ability of taxis in a city in order to fulfill the drive of more individuals. Also, the framework spares the aggregate travel separation of taxis while conveying travelers. Thirdly, the framework can likewise spare the taxi charge for every individual rider while the benefit of cabbies does not diminish contrasted and the situation where no taxi-sharing is directed. Also, the trial results advocated the importance of the double side seeking calculation. Contrasted with the single-side taxi seeking calculation, the double side taxi looking calculation lessened the calculation cost. The exploratory results additionally recommend that reordering the purposes of a timetable before the insertion of the new ride solicitation are redundant practically speaking with the end goal of travel separation minimization. Later on, we consider consolidating the noteworthiness of cab drivers and riders into the taxi looking and planning calculations. Moreover, we will encourage lessen the travel separation of taxis by means of ridesharing. We likewise consider refining the ridesharing model by presenting social limitations, for example, sexual orientation inclination, propensities inclination (e.g., some individuals may lean toward co-travelers who don't smoke).

REFERENCES

- Attanasio, A., J.-F. Cordeau, G. Ghiani, and G. Laporte, "Parallel Tabu search heuristics for the dynamic multivehicle dial-a-ride problem," Parallel Comput., vol. 30, no. 3, pp. 377–387, Mar. 2004.
- Balan, R., K. Nguyen, and L. Jiang, 2011. "Real-time trip information service for a large taxi fleet," in Proc. 9th Int. *Conf. Mob. Syst. Appl. Serv.*, pp. 99–112.
- Baldacci, R., V. Maniezzo, and A. Mingozzi, 2004. "An exact method for the car pooling problem based on lagrangean column generation," *Oper. Res.*, vol. 52, no. 3, pp. 422– 439.
- Beaudry, A., G. Laporte, T. Melo, and S. Nickel, 2010. "Dynamic transportationof patients in hospitals," OR Spectr., vol. 32, no. 1, pp. 77–107.
- C. J.-F. and L. G. 2003. "A tabu search heuristic for the static multivehicledial-a-ride problem," *Transp. Res. Part B Methodol.*, vol. 37,no. 6, pp. 579–594.
- Calvo, R. W., F. de Luigi, P. Haastrup, and V. Maniezzo, 2004. "A distributed geographic information system for the daily carpooling problem," *Comput.Oper.Res.*, vol. 31, pp. 2263–2278.
- Cordeau J.-F. and G. Laporte, 2007. "The dial-a-ride problem: Modelsand algorithms," *Ann. Oper. Res.*, vol. 153, no. 1.
- Cordeau, J. 2003. "A branch-and-cut algorithm for the dial-aride problem," *Oper. Res.*, vol. 54, pp. 573–586.
- Dumas, Y., J. Desrosiers, and F. Soumis, "The pickup and delivery problem with time windows," Eur. J. Oper. Res., vol. 54, no. 1, pp. 7–22, Sep. 1991.
- Ge, Y., H. Xiong, A. Tuzhilin, K. Xiao, M. Gruteser, and M. Pazzani, 2010. "An energy-efficient mobile recommender system," in Proc. 16thACM SIGKDD Int. Conf. Knowl. Discovery Data Mining, pp. 899–908.

- Horn, M. E. T. 2002. "Fleet scheduling and dispatching for demandresponsive passenger services," *Transp. Res. Part CEmerg. Technol.*, vol. 10, no. 1, pp. 35–63.
- Hvattum, L. M., A. Løkketangen, and G. Laporte, "A branchandregretheuristic for stochastic and dynamic vehicle routing problems," Networks, vol. 49, no. 4, pp. 330–340, Jul. 2007.
- KamarE. and E. Horvitz, 2009. "Collaboration and shared plans in the open world: Studies of ridesharing," in Proc. 21st Int. Jont Conf. Artif. Intell., pp. 187–194.
- Ma, S., Y. Zheng, and O. Wolfson, 2013. "T-Share: A largescale dynamic ridesharing service," in Proc. 29th IEEE Int. *Conf. Data Eng.*, pp. 410–421.
- Ma, S., Zheng, Y. and Wolfson, O., 2015. Real-time city-scale taxi ridesharing. IEEE Transactions on Knowledge and Data Engineering, 27(7), pp.1782-1795.
- Santani, D., R. K. Balan, and C. J. Woodard, "Spatio-temporal efficiency in a taxi dispatch system," Research Collection School Of Information Systems, Singapore Management University, Oct. 2008.
- Wolfson,O., A. P. Sistla, B. Xu, J. Zhou, S. Chamberlain, Y. Yesha, and N. Rishe, 1999. "Tracking moving objects using database technology in DOMINO," in Proc. 4th Int. Workshop Next Generation *Inf. Technol. Syst.*, pp. 112– 119.
- Wong,K., I. Bell, and G. H. Michael, "Solution of the dial-aride problem with multi-dimensional capacity constraints," Int. Trans. Oper. Res., vol. 13, no. 3, pp. 195–208, May 2006.
- Wu,W., W. S. Ng, S. Krishnaswamy, and A. Sinha, "To Taxi or Not to Taxi?—Enabling personalised and real-time transportation decisions for mobile users," in Proc. IEEE 13th Int. Conf. Mob. Data Manage. Jul. 2012, pp. 320–323.
- Xiang, Z., C. Chu, and H. Chen, 2006. "A fast heuristic for solving a large-scale static dial-a-ride problem under complex constraints,"*Eur. J. Oper.Res.*, vol. 174, no. 2, pp. 1117–1139.
- Yamamoto, K., K. Uesugi and T. Watanabe, 2008. "Adaptive routing of cruising taxis by mutual exchange of pathways," in Proc. 12th Int. Conf. Knowledge-Based Intell. Inf. Eng. Syst., Part II, pp. 559–566.
- Yuan, J., Y. Zheng, X. Xie and G. Sun, 2011. "Driving with knowledgefrom the physical world," in Proc. 17th ACM SIGKDD Int. Conf. Knowl. *Discovery Data Mining*, pp. 316–324.
- Yuan, J., Y. Zheng, C. Zhang, W. Xie, X. Xie, G. Sun, and Y. Huang, 2010. "T-drive: Driving directions based on taxi trajectories," in Proc. 18th SIGSPATIAL Int. Conf. Adv.Geographic Inf. Syst., pp. 99–108.
- Yuan, J., Y. Zheng, C. Zhang, X. Xie, and G.-Z. Sun, 2010. "An interactive-voting based map matching algorithm," in Proc. 11th Int. Conf. Mobile Data Manage., pp. 43–52.
- Yuan, J., Y. Zheng, L. Zhang, Xi. Xie, and G. Sun, 2011. "Where to find my next passenger," in Proc. 13th Int. Conf. Ubiquitous Comput., pp. 109–118.
- Zhang D. and T. He, 2013. "CallCab: A unified recommendation system for carpooling and regular taxicab services," in Proc. IEEE Int. Conf. Big Data, pp. 439–447.
